

Remote Bathymetric Survey in Kalgoorlie Mine Pits, Australia

Norton Gold Fields Limited operates a gold mining and processing operation in Kalgoorlie, Australia. Impounded waters are part and parcel of gold mining from the development of mining pits and dewatering operations.

Previously, volume surveys of impounded waters in pit lakes had been undertaken using Total Station positioning and soundings taken from a boat on the lake. This was a labour intensive process with up to four people required for the survey. In addition to this was the safety concerns associated with working on the water in boats. Kellie Carter, Senior Environmental Advisor, approached Xylem regarding any possible solutions to make this process more efficient.

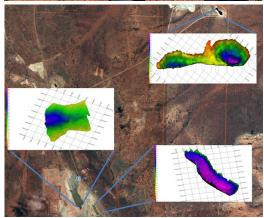
"This was a labour intensive process with up to four people required for the survey. In addition to this was the safety concerns associated with working on the water in boats."

Having previously undertaken a successful bathymetric survey using a radio controlled boat of a pond in the Tropicana Mining Lease, Xylem was engaged to undertake bathymetric surveys at three of the Pit Lakes within the Norton Gold Fields.

Surveys were conducted at three mining pits in January 2018 using the Xylem UK rQPOD radio controlled vessel and the SonTek HydroSurveyor-M9 system over two days. Speed of sound in water corrections, an integral part of any acoustic survey, were carried out using the SonTek CastAway-CTD. HYPACK software managed the preparation, survey, processing and outputs for the survey.









The survey assignment was unique with a large and very shallow lake (maximum depth 1.6m) followed by a very deep, steep walled mining pit (maximum depth 56m). The final lake, maximum depth of 6m was a steep walled figure of eight pit. As such, the radio controlled boat had to be operated from up to 362 metres away.

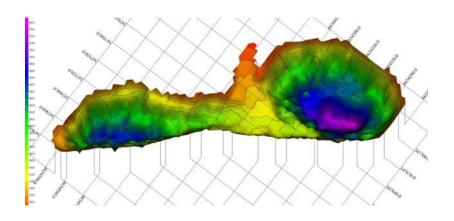
Key Statistics from the Survey

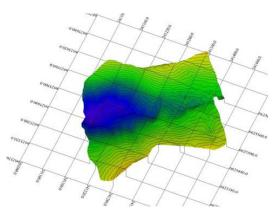
Furthest distance RC boat operated	362 m
Maximum depth	56 m
Total distance surveyed	18,000 m
Total area surveyed	175,000 m ²

The resultant bathymetric data is used to build a model of the surveyed area and subsequently volume can be determined. Accurate volumes of impounded water are a key environmental reporting requirement. Kellie Carter also mentioned that she could see the value for quickly and safely determining volumes of water required for dewatering and thus ensuring correct pumping capacities as well as suction placement can be assessed.











SonTek HydroSurveyor-M9



SonTek RQPod Remote Survey Boat



SonTek CastAway-CTD



SonTek

inquiry@sontek.com www.sontek.com

Xylem Kalgoorlie 45 Broadwood Street

Kalgoorlie WA, Australia 6430

Xylem Analytics Australia

salesAus@xyleminc.com www.xylem-analytics.com.au

Xylem Analytics Asia Pacific analytics.asia-pacific@xyleminc.com www.xylem-analytics.asia

Xylem Analytics New Zealand analytics.nz-pacific@xyleminc.com

analytics.nz-pacific@xyleminc.com www.xylem.com

Xylem Analytics South Asia analytics.india@xyleminc.com www.xylem-analytics.in

Xylem Analytics Vietnam

analytics.vietnam@xyleminc.com www.xylem-analytics.vn

Xylem Analytics Japan ysijapan.support@xyleminc.com <u>www.xylem-analytics.jp</u>